#### GEOGRAPHY

Paper 1 Core Geography INSERT 9696/12 May/June 2012

3 hours

#### READ THESE INSTRUCTIONS FIRST

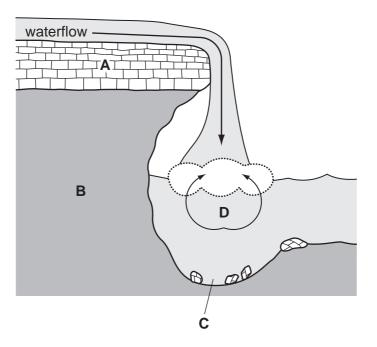
This Insert contains all the Figures and the Photograph referred to in the questions.

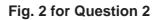
This document consists of 7 printed pages and 1 blank page.



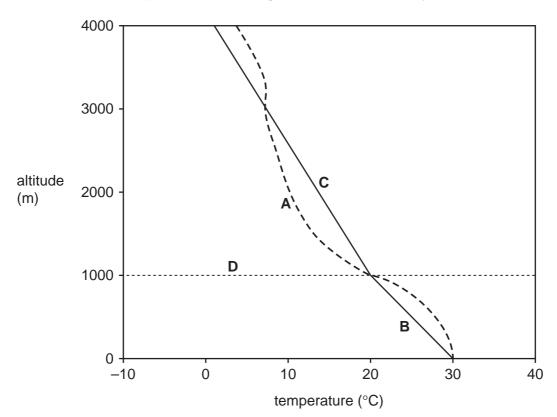
# Fig. 1 for Question 1

#### Cross section of a waterfall



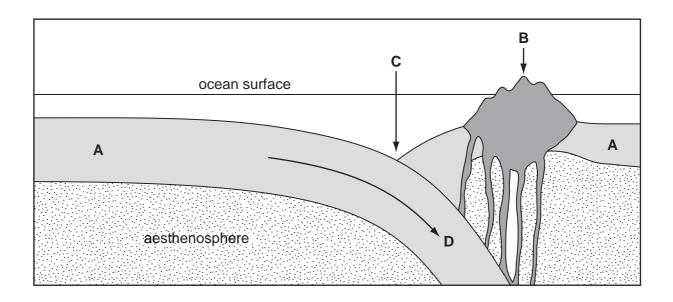


Lapse rates showing conditional instability



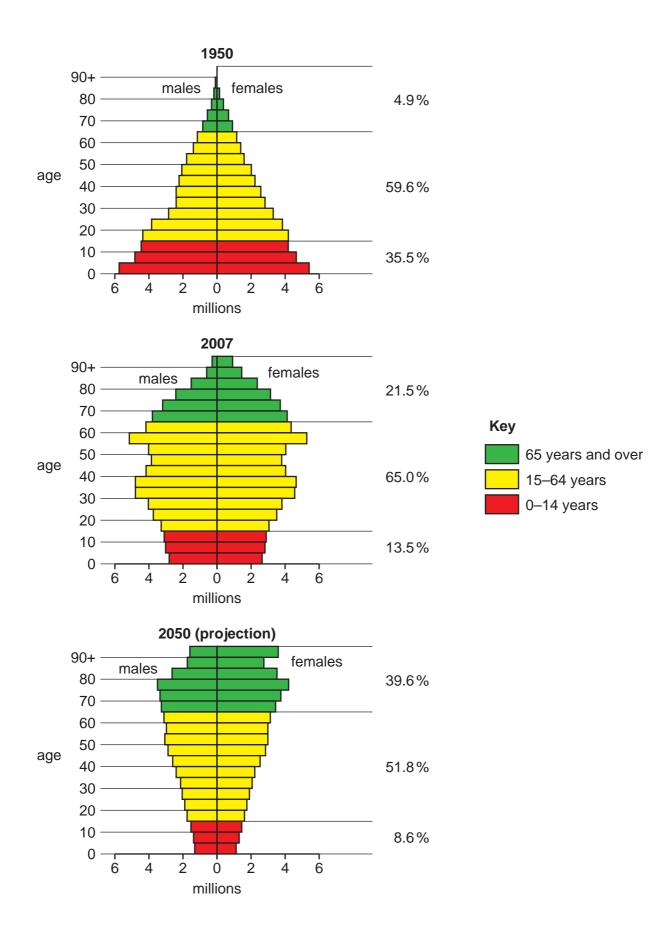
# Fig. 3 for Question 3

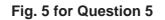
### A destructive (convergent) plate boundary



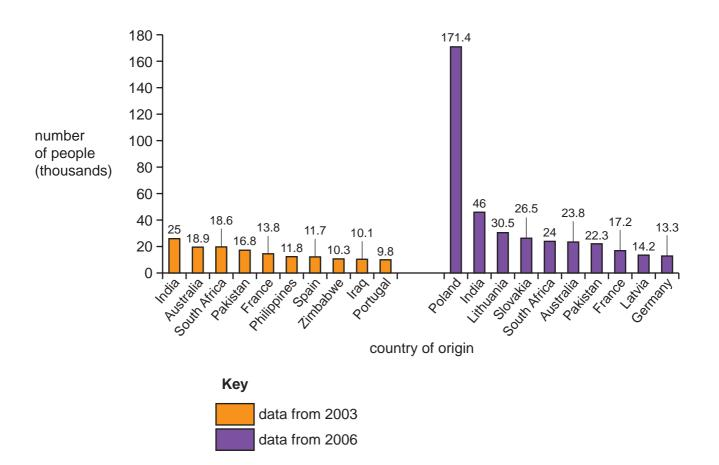
#### Fig. 4 for Question 4

#### Age/sex pyramids for Japan









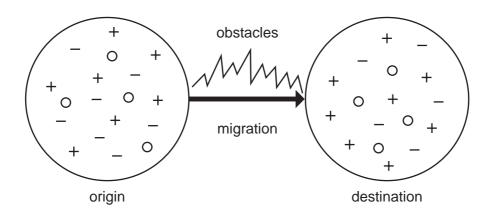
# Photograph A for Question 6

### A squatter settlement in Freetown, Sierra Leone



# Fig. 6 for Question 11

#### A model of migration



# Key

- + positive factor
- negative factor
- O neutral factor

# 8

### **BLANK PAGE**

Permission to reproduce items where third-party owned material protected by copyright is included has been sought and cleared where possible. Every reasonable effort has been made by the publisher (UCLES) to trace copyright holders, but if any items requiring clearance have unwittingly been included, the publisher will be pleased to make amends at the earliest possible opportunity.

University of Cambridge International Examinations is part of he Cambridge Assessment Group. Cambridge Assessment is the brand name of University of Cambridge Local Examinations Syndicate (UCLES), which is itself a department of the University of Cambridge.